Appendix 16-7

Construction Access Routes

<u>Riverside Site – Construction Access Routes</u>

Route 1:

From southeast: Waterford, NY

To: Riverside Site (Case Rd & Weaver Rd, Brownville NY)

Distance: 217 miles

Time: 3 hours 24 minutes



- 1. Head northwest on Division St toward 7th St
- 2. Turn left at the 1st cross street onto 7th St
- 3. Turn right onto Broad St
- 4. Continue onto NY-32 S/9th St
- 5. Turn left onto NY-787 S
- 6. Take exit 9W to merge onto NY-7 W toward I-87/Schenectady/Saratoga Springs
- 7. Merge onto NY-7 W
- 8. Use the left lane to merge onto I-87 S toward Albany
- 9. Use the right 2 lanes to take exit 1E-W to merge onto I-87 S/I-90 W toward New York/Buffalo
- 10. Keep left to continue on I-90 W
- 11. Take exit 34A to merge onto I-481 N toward Oswego

- 12. Take exit 9N to merge onto I-81 N toward Watertown
- 13. Keep left to stay on I-81 N
- 14. Take exit 42 for NY-177 toward Smithville/Adams Center
- 15. Turn left onto NY-177 W/S Harbor Rd
- 16. Continue onto County Rte 66/Old Salt Point Rd
- 17. Continue onto NY-180 N
- 18. Turn left onto NY-12E N
- 19. Turn right onto Weaver Rd
- 20. Arrive at intersection of Case Rd & Weaver Rd

Route 2:

From south: Cortland, NY

To: Riverside Site (Case Rd & Weaver Rd, Brownville NY)

Distance: 110 miles

Time: 1 hour 49 minutes



- 1. Head south on Main St toward Orchard St
- 2. Turn left onto Central Ave
- 3. Turn left onto Greenbush St
- 4. Turn right onto Elm St
- 5. Turn left onto Pomeroy St
- 6. Continue onto Clinton Ave
- 7. Turn left to merge onto I-81 N toward Syracuse
- 8. Merge onto I-81 N
- 9. Keep left to stay on I-81 N
- 10. Keep left to stay on I-81 N
- 11. Keep left to stay on I-81 N
- 12. Take exit 42 for NY-177 toward Smithville/Adams Center
- 13. Turn left onto NY-177 W/S Harbor Rd

- 14. Continue onto County Rte 66/Old Salt Point Rd
- 15. Continue onto NY-180 N
- 16. Turn left onto NY-12E N
- 17. Turn right onto Weaver Rd
- 18. Arrive at intersection of Case Rd & Weaver Rd

Route 3:

From south: Ithaca, NY

To: Riverside Site (Case Rd & Weaver Rd, Brownville NY)

Distance: 134 miles

Time: 2 hours 20 minutes



- 1. Head north on N Albany St toward Cascadilla St
- 2. Turn left onto Cascadilla St
- 3. Turn right onto NY-13 N/N Meadow St
- 4. Turn left onto NY-13 N/North St
- 5. Keep left to continue on NY-13 S
- 6. Continue onto NY-281 N/West Rd
- 7. Turn right
- 8. Use any lane to turn slightly right onto the I-81 S ramp
- 9. Merge onto I-81 N
- 10. Keep left to stay on I-81 N
- 11. Keep left to stay on I-81 N
- 12. Keep left to stay on I-81 N
- 13. Take exit 42 for NY-177 toward Smithville/Adams Center
- 14. Turn left onto NY-177 W/S Harbor Rd
- 15. Continue onto County Rte 66/Old Salt Point Rd

- 16. Continue onto NY-180 N
- 17. Turn left onto NY-12E N
- 18. Turn right onto Weaver Rd19. Arrive at intersection of Case Rd & Weaver Rd

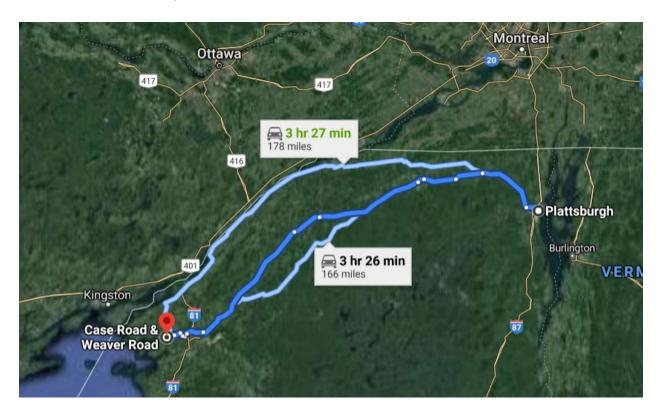
Route 4:

From east: Plattsburgh, NY

To: Riverside Site (Case Rd & Weaver Rd, Brownville NY)

Distance: 164 miles

Time: 204 minutes



- 1. Head west on Cornelia St toward Margaret St
- 2. Turn right onto Margaret St
- 3. Turn left onto Robinson Terrace
- 4. Turn right onto NY-22 N/Oak St
- 5. Continue straight onto NY-374 W
- 6. Turn right onto NY-190 W
- 7. Turn left to stay on NY-190 W
- 8. Turn right to stay on NY-190 W
- 9. Continue straight onto County Rte 24/Brainardsville Rd
- 10. Turn left onto US-11 S
- 11. Turn left onto Finney Blvd
- 12. Turn right at the 1st cross street onto NY-11B S/Franklin St
- 13. Continue onto Elm St

- 14. Use the middle lane to turn right onto Market St
- 15. Turn left onto Sandstone Dr
- 16. Sandstone Dr turns slightly right and becomes US-11 S/Maple St
- 17. Turn left onto US-11 S/Gouverneur St
- 18. Turn right onto Leray St
- 19. Continue onto Noble St
- 20. Slight left onto Willow St
- 21. Continue straight onto Willow Ave
- 22. Continue onto Jenkins Rd
- 23. Continue onto Parish Rd
- 24. Turn right onto Carr Rd
- 25. Turn right onto NY-12 N
- 26. Turn left onto Allen Rd
- 27. Turn right onto County Rd 54
- 28. Turn left onto Witt Rd
- 29. Turn right onto Case Rd
- 30. Arrive at intersection of Case Rd & Weaver Rd

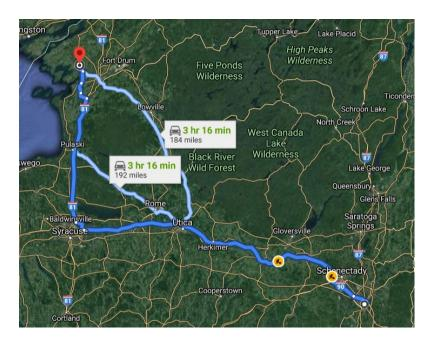
Route 5:

From southeast: Albany, NY

To: Riverside Site (Case Rd & Weaver Rd, Brownville NY)

Distance: 211 miles

Time: 192 minutes



- 1. Head southeast on Washington Ave toward Eagle St
- 2. Turn left onto Eagle St
- 3. Turn right onto Pine St
- 4. Turn left onto N Pearl St
- 5. Turn right to merge onto I-787 N
- **6.** Merge onto I-787 N
- 7. Use the right 2 lanes to take exit 5 to merge onto I-90 W toward Buffalo
- 8. Keep left to stay on I-90 W
- 9. Take exit 34A to merge onto I-481 N toward Oswego
- 10. Take exit 9N to merge onto I-81 N toward Watertown
- 11. Take exit 42 for NY-177 toward Smithville/Adams Center
- 12. Turn left onto NY-177 W/S Harbor Rd
- 13. Continue onto County Rte 66/Old Salt Point Rd
- 14. Continue onto NY-180 N
- 15. Turn left onto NY-12E N
- 16. Turn right onto Weaver Rd
- 17. Arrive at intersection of Case Rd & Weaver Rd

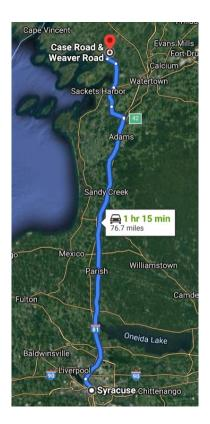
Route 6:

From south: Syracuse, NY

To: Riverside Site (Case Rd & Weaver Rd, Brownville NY)

Distance: 76.7 miles

Time: 75 minutes



- 1. Head north on S State St toward E Fayette St
- 2. Continue straight onto N State St
- 3. Turn left onto Hickory St
- 4. Take the ramp onto I-81 N
- 5. Merge onto I-81 N
- 6. Keep left to stay on I-81 N
- 7. Take exit 42 for NY-177 toward Smithville/Adams Center
- 8. Turn left onto NY-177 W/S Harbor Rd
- 9. Continue onto County Rte 66/Old Salt Point Rd
- 10. Continue onto NY-180 N
- 11. Turn left onto NY-12E N
- 12. Turn right onto Weaver Rd
- 13. Arrive at intersection of Case Rd & Weaver Rd

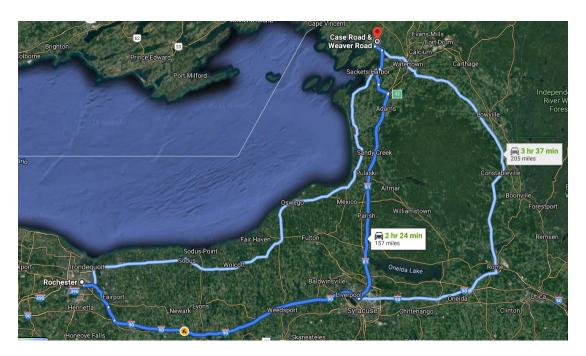
Route 7:

From southwest: Rochester, NY

To: Riverside Site (Case Rd & Weaver Rd, Brownville NY)

Distance: 157 miles

Time: 144 minutes



- 1. Head south on South Ave toward E Broad St
- 2. Slight left onto NY-31 E
- 3. Use the right lane to take the ramp onto I-490 E
- 4. Merge onto I-490 E
- 5. Keep left to stay on I-490 E
- 6. Keep left to stay on I-490 E
- 7. Take the exit on the left onto I-90 E toward Albany
- 8. Take exit 36 to merge onto I-81 N toward Watertown
- 9. Take exit 42 for NY-177 toward Smithville/Adams Center
- 10. Turn left onto NY-177 W/S Harbor Rd
- 11. Continue onto County Rte 66/Old Salt Point Rd
- 12. Continue onto NY-180 N
- 13. Turn left onto NY-12E N
- 14. Turn right onto Weaver Rd
- 15. Arrive at intersection of Case Rd & Weaver Rd